

जामांग प्रांतिक OTES ON THE INVASIO MARYLAND AND PENNSYLVANIA THE BATTLE OF GETTYSBURG EXPLANATORY MAP SOUVENIR ALBOM. Thursday of the state of the st




Published by Ward Brothers Columbus 0. Copyrighted 1888 by G.E. Jacobs Gettysburg Pa



VIEW FROM DEVIL'S DEN LOOKING OVER THE VALLEY OF DEATH TO LITTLE ROUND TOP.



VIEW FROM SUMMIT OF LITTLE ROUND TOP OVERLOOKING VALLEY OF DRATH & THE WHEAT FIELD.



HIGH WATER MARY OF THE REBELLION. VIEW FROM POSITION HELD BY PHILADELTH'S BRIGADE, OF THE GROUND OVER WHICH PICKETT'S CHARGE WAS MADE.




CULPS HILL, VIEW FROM EAST CEMETERY HILL.



THE WHEAT FIELD & LITTLE ROUND TOP.

2 Nº CO. ANDREW SHARP SHOOTERS MASS. VOLS.



LUTHERAN THEOLOGICAL SEMINARY,



USED AS HOSPITAL DURING BATTLE.




USED BY GEN. LEE IN TAKING OBSERVATIONS.




GEN. LEE'S HEADQUARTERS.



GEN. SLOCUM'S HEADQUARTERS.



CONFEDERATE MONUMENT, POWERS HILL.



GEN. MEAD'S HEADQUARTERS.




THE DEVIL'S DEN.





BATTERY ON EAST CEMETERY HILL, CITY RESERVOIR & GETTYSBURG IN THE DISTANCE.




14th INDIANA MONUMENT AND EAST CEMETERY HILL.









VIEWS TAKEN FROM THE CELEBRA



PAUL PHILIPPOTEAUX PAINTINGS.

125



